# Recurrent constructional pattern of the crustacean burrow Sinusichnus sinuosus from the Paleogene and Neogene of Spain

ZAIN BELAÚSTEGUI, JORDI M. DE GIBERT, MIGUEL LÓPEZ-BLANCO, and ILDEFONSO BAJO



Belaústegui, Z., Gibert, J.M. de, López-Blanco, M., and Bajo, I. 2014. Recurrent constructional pattern of the crustacean burrow *Sinusichnus sinuosus* from the Paleogene and Neogene of Spain. *Acta Palaeontologica Polonica* 59 (2): 461–474.

New occurrences of *Sinusichnus sinuosus* described in the Cenozoic of Spain evidence the almost continuous fossil record of this ichnospecies from the Upper Cretaceous to the Lower Pliocene. Morphological and size features of these highly regular sinusoidal burrows have been analyzed, showing a very recurrent constructional pattern through time. Such features are also constant along the ontogeny of the producer. The large number of similarities that this ichnogenus shares with fodinichnial burrow systems, such as *Thalassinoides*, *Ophiomorpha*, or *Spongeliomorpha*, point to a crustacean authorship. Since this sinusoidal architecture is also common among some graphoglyptids, other behavioral strategies are discussed. The ichnogenus *Sinusichnus* occurs commonly in shallow marine environments, in particular to deltaic depositional settings.

Key words: Decapoda, Sinusichnus sinuosus, bioturbation, Eocene, Miocene, Pliocene, Spain.

Zain Belaústegui [zbelaustegui@ub.edu] and Miguel López-Blanco [m.lopezblanco@ub.edu], Departament d'Estratigrafía, Paleontologia i Geociències Marines, Universitat de Barcelona, Martí i Franquès s/n, 08028 Barcelona, Spain; Ildefonso Bajo [ildebajo@gmail.com], Sección de Paleontología, Museo de la Ciudad, Juez Pérez Díaz, s/n, 41500 Alcalá de Guadaíra, Spain.

Jordi M. de Gibert passed away on September 23th, 2012.

Received 26 June 2012, accepted 28 June 2013, available online 9 July 2013.

Copyright © 2014 Z. Belaústegui et al. This is an open-access article distributed under the terms of the Creative Commons Attribution License, which permits unrestricted use, distribution, and reproduction in any medium, provided the original author and source are credited.

# Introduction

Decapods are among the most common burrowers in Mesozoic and Cenozoic shallow marine depositional settings as they are in modern environments. Their burrows include a variety of architectures, the most common being branching tunnel networks preserved in the fossil record as ichnofossils of the *Ophiomorpha–Thalassinoides–Spongeliomorpha* group (Bromley 1996), also referred to as "Ophiomorphias" (Seilacher 2007). Gibert (1996) added a fourth ichnogenus to this group, *Sinusichnus*, which was characterized by the sinuous geometry of the tunnels, which often exhibit high regularity (Gibert et al. 1999). This trace fossil was originally described from the Lower Pliocene of the NW Mediterranean, but later new occurrences were reported from the Upper Cretaceous of Germany (Kappel 2003) and Antarctica

(Buatois et al. 2009), and the Oligo-Miocene of Venezuela (Buatois et al. 2009). In the present contribution, four new records are described from the Middle–Upper Eocene of the Ebro Basin (NE Spain), the Middle Miocene of the Camp de Tarragona Basin (NE Spain), and two localities of the Upper Miocene of the Guadalquivir Basin (SW Spain). These new occurrences allow having a more complete picture of the paleoenvironmental and stratigraphic record of the ichnogenus and demonstrate that it was more common than previously thought (cf. Gibert 1996). Previous paleobiologic interpretations of the sophisticated behavioral program that produced such regularly complex burrow networks are revised under the light of the new material and new hypotheses are discussed.

Abbreviations.—A, amplitude;  $\emptyset$ , diameter;  $\lambda$ , wavelength; R, correlation coefficient.

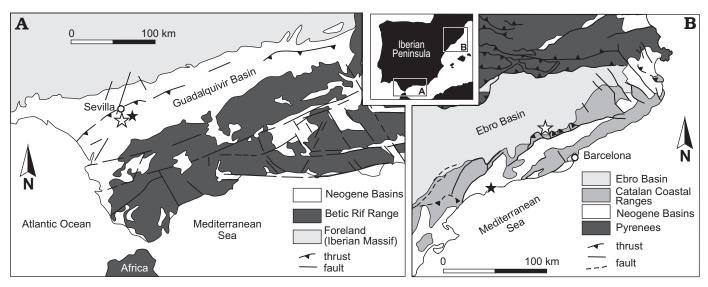


Fig. 1. Geographic and geologic setting. **A.** Synthetic geological map of the Guadalquivir Basin and surrounding areas. The black star shows the location of the Alcalá de Guadaíra outcrop, and the white star that of the Dos Hermanas locality. **B.** Synthetic geological map of Catalonia (NE Spain). The white star shows the location of the Vilomara outcrop in the Ebro Basin, and the black star that of the Waikiki Beach locality in the El Camp de Tarragona Basin. Inset map in between, displays the position of both areas in the Iberian Peninsula.

## Geological setting

**Eocene of the Ebro Basin (NE Spain)**.—The Ebro Basin is a triangular-shaped foreland basin bounded by three thrustand-fold mountain belts: the Pyrenees to the north, the Iberian chain to the southwest and the Catalan Coastal ranges to the southeast (Fig. 1B). It represents the non-deformed part of the South-Pyrenean foreland basin. The South-Pyrenean foreland evolved from Late Cretaceous to Miocene times in response to flexural subsidence related to the growth of the mentioned mountain belts driven by convergence and collision between the Iberian and European Plates (Zoetemeijer et al. 1990; Vergés et al. 2002). The sedimentary infill of the basin can be subdivided into a lower stage (Ilerdian to Priabonian) including marine sedimentation and an upper endorheic stage (Priabonian to Miocene). The studied section in the Santa Creu valley near El Pont de Vilomara, hereafter called as Vilomara, corresponds to delta front and prodelta-slope facies belts of the Sant Llorenç del Munt fan-delta complex of López-Blanco (1993), developed on the SE Ebro Basin margin, attached to the Catalan Coastal ranges, during Bartonian to Priabonian times (Gómez-Paccard et al. 2012). The studied sections belong to the Vilomara T-R composite sequence in the regressive sequence set of the Milany megasequence (López-Blanco 1993; López-Blanco et al. 2000c). Paleoclimatic conditions deduced from pollen remains (Cavagnetto and Anadón 1996) were wet and warm related to tropical and subtropical conditions (López Blanco et al. 2000a).

Sub-aqueous facies belts defined in the detrital fan-delta complex by López-Blanco (1993) are: (i) fan-delta front sandstones and conglomerates deposited as mouth bars and subsequently modified by wave action and organic reworking and; (ii) fan-delta slope/offshore mostly constituted by prodelta

marls which may include some sandy and conglomeratic sediment gravity flow deposits (turbidites and hyperpicnites).

Sinusichnus sinuosus occurs in different fan-delta front to slope horizons along the Vilomara sequence. Specifically, the ichnospecies is abundant in siltstone to fine-grained sandstone units located on the upper part of the sequence.

Middle Miocene of the El Camp de Tarragona Basin (NE Spain).—The El Camp de Tarragona Basin constitutes a tectonic depression located in the emerged sector of the Valencia Trough, an extensional system of grabens and horsts developed during the latest Oligocene and Miocene between the eastern part of the Iberian Peninsula and the Balearic promontory (Fontboté et al. 1990; Roca et al. 1999; Cabrera et al. 2004). The sedimentary infill of the El Camp Basin is constituted of Middle Miocene deposits belonging to the Garraf (Langhian) and Tarragona (Serravalian) Depositional Sequences (Cabrera et al. 1991). The best exposures are located along the coast and correspond to the Tarragona Sequence, which was deposited under shallow marine conditions in a mixed siliciclastic-carbonate platform. Facies include a variety of calcisiltites, biocalcarenites, coquinas and more rarely terrigenous sandstone beds. The fossil assemblage is characteristic of temperate (non-tropical) carbonates (Belaústegui and Gibert 2011).

Sinusichnus sinuosus has been found only in one locality at Waikiki beach, east of the city of Tarragona (Fig. 1B). The outcrop exposes a well-developed coarsening-upward sequence in which basal calcisiltite levels gradually change to more and more coarse-grained calcarenite units (Belaústegui and Gibert 2009; Belaústegui et al. 2011, 2012). In particular, S. sinuosus occurs right on top of this sequence within a fine-to-medium-grained quartzitic biocalcarenite overlain by 2 m of grey marls with rare sandstone intercalations.



Fig. 2. The crustacean burrow *Sinusichnus sinuosus* Gibert, 1996 from the Eocene Vilomara outcrop in the Ebro Basin, Spain. **A.** System displaying the characteristic sinuous tunnels and Y-shaped branching. Upper part of the burrow is concave as only spreiten are preserved and the final passive infill of the tunnel is lacking. **B.** Two intersecting burrows. The one on the lower part of the picture displays a typical H-shaped geometry. **C.** Sinuous tunnel showing retrusive spreiten. Field photographs.

#### Upper Miocene of the Guadalquivir Basin (SW Spain).

—The Guadalquivir Basin is a WSW-ENE depression extending from the Atlantic coast of Huelva to the surroundings of Jaén in south-western Spain. It constitutes a foreland basin located between the Betic Cordillera to the south and its passive margin of the Iberian Massif to the north (Sanz de Galdeano and Vera 1992; Vera 2000) (Fig. 1A). The upper Neogene sedimentary infill of the Guadalquivir Basin consists of five sequences (A–E) ranging from the early Tortonian to the Quaternary (Sierro et al. 1990, 1996; González-Delgado et al. 2004). In the southern sector of the basin, upper Tortonian(?)—Messinian to Pliocene deposits lie on top of olistostromic units derived from the front of the Subbetic External Zones (Riaza and Martínez del Olmo 1996; Braga et al. 2002).

The studied outcrops are located in the vicinity of the city of Sevilla, in the localities of Alcalá de Guadaíra and Dos Hermanas (Fig. 1A). At Alcalá de Guadaíra, Sinusichnus sinuosus occurs in the base of the calcarenites of the Guadaíra Formation (sensu Verdenius 1970), also known as "Caliza Tosca" (sensu Perconig 1966). This unit is composed of cross-bedded, fine- to medium-grained calcarenites with thin interbedded clay beds, containing abundant pectinid and oyster shells. The second locality, at Dos Hermanas, consists of a succession of interbedded greenish clay and sand with fossils of pectinids, oysters, gastropods, and plant remains. They are uncomformably deposited on a calcarenitic unit ("Caliza Tosca") and are referred to as "Formación Amarilla" in the local geologic map (Torres et al. 1977). Strata from both localities are dated as Messinian (upper Miocene) based on their foraminiferal content (Rico-García et al. 2008 and IB unpublished data).

# Description of the trace fossils

The burrow systems studied herein bear the diagnostic features of Sinusichnus sinuosus as originally described by Gibert (1996). They constitute complex, predominantly bidimensional networks consisting of sinusoidal tunnels (Figs. 2–5). The tunnels are horizontal or only gently oblique (rarely more than 15°) to bedding, and display elliptical sections with constant width along the systems. They commonly bear branching. Tunnel junctions are typically Y-shaped (Figs. 2A, 3B, 4A, 5B), and often two adjacent branching points generate a characteristic H-shaped morphology (Fig. 2B), which was noted as a characteristic feature by Gibert (1996) and Gibert et al. (1999). Other forms of branching are much less common. Only in the Eocene specimens from Vilomara we observed multiple convergent tunnels, similar to those figured by Gibert et al. (1999: fig. 2G) and referred to as *Phycodes*-like branching by Buatois et al. (2009: fig. 2C). It is not clear how the burrow system was connected to the seafloor. We recognized neither a vertical shaft originating in a tunnel junction as the one described and figured by Gibert et al. (1999: fig. 2H) from a Pliocene specimen nor any other element that might have served as a burrow opening. Spreiten were not considered a diagnostic feature but a very common architectural element of Sinusichnus sinuosus by Gibert (1996). Nevertheless, such feature is present in all specimens studied herein from Paleogene and Neogene localities (Figs. 2C, 4B–D). They are vertical retrusive spreiten (not oblique as some from Pliocene examples; Gibert 1996) and although they are generally around 3.5-4 cm high, some specimens at Dos Hermanas may reach up to 9 cm. Spreiten consist of




Fig. 3. The crustacean burrow *Sinusichnus sinuosus* Gibert, 1996 from the Middle Miocene of the Waikiki Beach outcrop in the El Camp de Tarragona Basin, Spain. **A.** Detail of a burrow partially filled with fine-grained sediment from the overlying marly unit. **B.** Detail of a Y-shaped branching point. **C.** Partial view of a more extensive network  $(C_1)$  showing variations in the sinuosity of tunnels and Y-shaped branching points; schematic drawing  $(C_2)$ . Field photographs.

sediment of the same composition as the enclosing substrate and they may be topped by a string of sediment of different nature corresponding to the passive infill of the actual tunnel (Fig. 4D). This may be coarser- or finer-grained than the host rock, but generally better sorted.

The most striking characteristic of *Sinusichnus sinuosus* is the sinusoidal regularity of the path of the tunnels. Each one of the branches generally displays more or less consistent amplitude and wavelength values, although irregularities are partially seen along tunnels. Additionally, different sections in the same burrow systems may have different sinuosity. In order to characterize the geometry of the tunnels (Fig. 6), we measured amplitude (A), wavelength ( $\lambda$ ), and diameter ( $\emptyset$ ) of burrows from Vilomara (21 measurements), Tarragona (11), Dos Hermanas (19), and Alcalá de Guadaíra (18). Additionally, available material previously studied by Gibert et al. (1999) from the Pliocene localities of the Baix Ebre (23) and Baix Llobregat (17) were also measured for comparison.

Diameter and amplitude are comparable in all 6 trace fossil sites (Fig. 6). Average diameter varies from 0.95 to 1.9 cm among localities (Fig. 6). Nevertheless, the Vilomara specimens display a wide size distribution comparable to that seen in the Baix Ebre, because of the presence of very

small specimens (less than 1 cm wide) coexisting with the most usual size of around 1.5 cm. Amplitude displays a wide dispersion of values in most localities with averages ranging from 1.4 to 2.4 cm and absolute values between 0.45 and 4.35 cm (Fig. 6). Average wavelength varies between 11.4 and 16.2 cm except in the Baix Ebre where the abundance of smaller specimens lowers down the value to 8 cm.

An interesting parameter to characterize the sinuosity of the tunnels is the relation between  $\lambda$  and A. This has been represented for each locality in a bivariate diagram (Fig. 7A) and also a  $\lambda/A$  ratio (Fig. 6) has been calculated. Although the Eocene and Pliocene specimens exhibit good correlation between both parameters (R coefficient between 0.7 and 0.88), Sinusichnus from the three Miocene localities exhibit much lower correlation coefficients. These differences might be pointing to a lesser regularity of the Miocene burrow networks or to a deficient database due to limited available material. When plotting specimens from all 6 localities together, correlation coefficient R is 0.75. A/ $\lambda$  ratio is very constant among all localities, ranging from 0.13 to 0.17 in average with relatively limited dispersion (Fig. 6). This ratio, that determines the geometry of the sinusoid, is not dependant on burrow size (i.e., ontogeny) as shown by the low correlation coefficients between both (Fig. 7B).

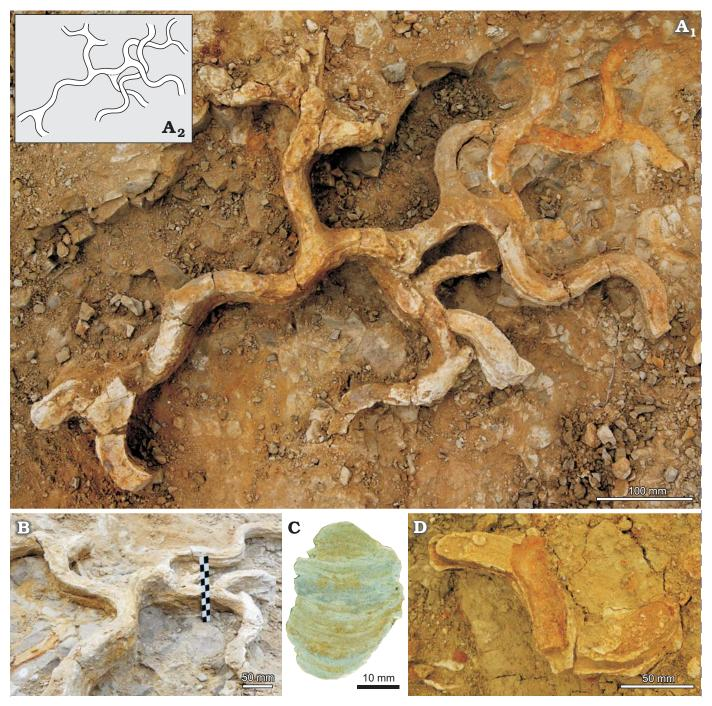


Fig. 4. The crustacean burrow *Sinusichnus sinuosus* Gibert, 1996 from the Upper Miocene Dos Hermanas outcrop in the Guadalquivir Basin, Spain. **A.** Plan view of two intersecting burrow systems (preserved as full-relieves)  $(A_1)$  and schematic drawing  $(A_2)$ . **B.** Semi-lateral view of the same systems, where it is possible to observe the thick spreiten. **C.** Transverse burrow section, showing the heterolithic composition of the spreiten. **D.** Detail showing the spreiten and the coarser-grained passive infill of the tunnel. Field photographs.

Two of the four localities with *Sinusichnus* studied herein correspond to detritic siliciclastic facies (Vilomara and Dos Hermanas), while in the other two, facies are dominantly carbonate (Alcalá de Guadaíra) or mixed terrigenous-carbonate (Tarragona). Eocene *Sinusichnus* from Vilomara, which are preserved as semirelieves and full-relieves, occur in silt to fine-grained sandstone layers. Tunnels generally have a coarser infill (medium- to coarse-grained sandstone) than

the host substrate, while spreiten may be heterolithic as the host sediment substrate. *Sinusichnus* may be very abundant in some levels. It co-occurs with other trace fossils such as common *Planolites* and less common *Asterosoma* and *Thalassinoides*.

The Messinian occurrence at Dos Hermanas shows some similarities with that of Vilomara. *Sinusichnus* abound all along a succession of interbedded silty clays and silty fine-





Fig. 5. The crustacean burrow *Sinusichnus sinuosus* Gibert, 1996 from the Upper Miocene Alcalá de Guadaíra outcrop in the Guadalquivir Basin, Spain. **A.** General view of an intensely bioturbated horizon, mostly consisting of numerous intersecting *Sinusichnus* networks. **B.** Detail of a Y-shaped branching point. Field photographs. Scale bars correspond to 10 cm.

grained sands, generally preserved as full reliefs below sand layers. Tunnels are filled with the overlying sediment, while spreiten consist of various sizes of sediment grains. Other trace fossils in this locality are common *Thalassinoides*, *Teichichnus*, spatangoid burrows (cf. *Bichordites*), and rarer *Planolites*, as well as frequent straight and robust (more than 10 cm in diameter), unbranched burrows.

At Alcalá de Guadaíra *Sinusichnus* occurs in a skeletal biocalcarenitic unit, mainly associated to thin clay-silt intervals. Bioturbation intensity due to *Sinusichnus* burrows is higher than in any other locality, reaching ichnofabric indices of 4 or 5 (sensu Droser and Bottjer 1986). Tunnel infill and spreiten usually bear the same sediment composition as that of the surrounding rock. A few *Thalassinoides* and spatangoid burrows (cf. *Bichordites*) are the only other trace fossils in this locality.

Finally, the Tarragona occurrence is limited to a single bioturbated horizon located on top of a bioclastic calcarenite unit overlain by an interval of terrigenous clays. Traces are preserved as negative epirelieves as tunnel infills are mostly eroded away. Occasionally, the infills consist of clays from the overlying unit indicating that *Sinusichnus* colonization is genetically related to the terrigenous unit. This is the only locality where *Sinusichnus* does not occur associated to other trace fossils.

### Discussion

**Tracemaker, construction, and function.**—Some of the architectural features of *Sinusichnus sinuosus* are comparable to those of common Mesozoic and Cenozoic, including modern, crustacean burrows. Thus, *Thalassinoides, Ophiomorpha*, and *Spongeliomorpha* (the "Ophiomorphids" of Seilacher 2007) correspond to large tunnel networks with characteristic Y-shaped branching points, which are often horizontally-developed and occasionally may bear retrusive spreiten (e.g., Bromley and Frey 1974; Ekdale 1992; Gibert and Ekdale 2010) (Fig. 8). Such general burrow architectures are well known in modern crustaceans, particularly among thalassinidean and alpheid decapods (e.g., Atkin-

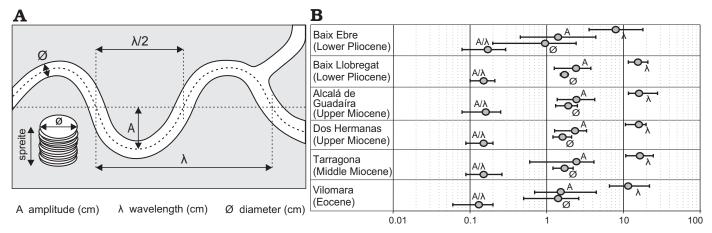


Fig. 6. Geometric parameters of the crustacean burrow *Sinusichnus sinuosus* Gibert, 1996. **A**. Schematic drawing showing the parameters that have been measured. **B**. Diagram comparing the amplitude (A), wavelength ( $\lambda$ ), diameter ( $\emptyset$ ), and A/ $\lambda$  ratio for the four occurrences studied herein and from two of the Lower Pliocene localities in NE Spain described by Gibert et al. (1999). Circle indicates average and bar expresses dispersion of the values.

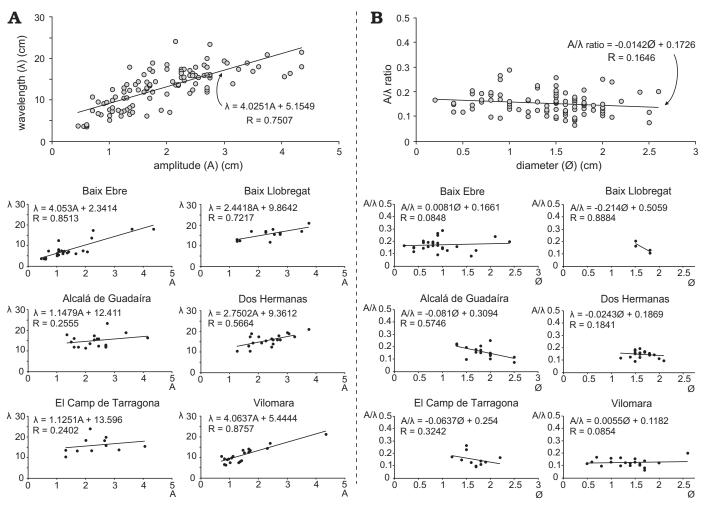


Fig. 7. Graphics illustrating the relation between some measured parameters of the crustacean burrow *Sinusichnus sinuosus* Gibert, 1996. **A.** Above, correlation plot of amplitude (A) versus wavelength ( $\lambda$ ) for all the specimens measured in the six localities. Below, same diagram for each one of the six localities individually. **B.** Above, correlation plot of diameter ( $\emptyset$ ) versus A/ $\lambda$  ratio for all the specimens measured in the six localities. Below, same diagram for each one of the six localities individually.

son and Taylor 1988: Bromley 1996). Nevertheless, none of the previously reported crustacean burrow systems exhibit any geometry comparable to the sinusoidal regularity of Sinusichnus. The closest resemblance is that found in some burrow networks of the varunid brachyuran *Eriocheir* sinensis (Chinese mitten crab), reported by Rudnick et al. (2005). In their figure 3, they show a complex maze with multiple branching and sinuous tunnels. Nevertheless, this architecture does not display the regularity seen in Sinusichnus (Fig. 8). Additionally, the authors underlined the large morphological variability of the dwellings of the crab. while the geometric pattern of Sinusichnus is very consistent among specimens. The absence of modern analogues for Sinusichnus burrows may be due to the fact that casting of modern burrows have been mostly limited to intertidal or very shallow subtidal environments (e.g., Belaústegui et al. 2010; Pemberton et al. 1976; Pervesler and Dworschak 1985). Recent recovery of burrow casts from the deep sea (Seike et al. 2012), although expensive, may offer a future opportunity to have a better picture of the architectural diversity of decapod crustaceans.

Gibert et al. (1999) also contemplated the possibility of other invertebrates as possible *Sinusichnus* tracemakers. Some worm species construct open branched networks with irregularly sinuous tunnels (Fig. 8). Such is the case of the polychaete *Nereis virens* (Hertweck 1986), or the enteropneust *Stereobalanus canadensis* (Romero-Wetzel 1989; Bromley 1996). Nevertheless, this option seems less likely as worm burrows are generally smaller than those produced by decapods.

Bioglyphs (Ekdale and Gibert 2010) are a common feature in crustacean burrows useful for tracemaker identification (Gibert and Ekdale 2010). Although no evidence of scratching on the walls of *Sinusichnus sinuosus* has been recognized, Kappel (2003) erected a second ichnospecies, *S. priesti*, from the Upper Cretaceous of Germany with closely similar architecture to *S. sinuosus* but characterized by the presence of bioglyphs. Although his figures are not very clear, this author describes the bioglyphs as forming a crisscrossed pattern of scratches, similar to that of the crustacean burrow *Spongeliomorpha iberica* (e.g., Gibert and Ekdale 2010).

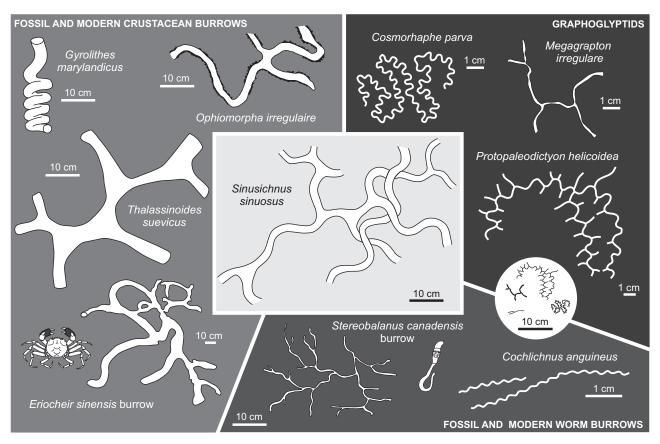


Fig. 8. Trace fossils and modern burrows that render some similarities to *Sinusichnus* crustacean burrow networks. Circle on the right shows graphol-glyptids and *Cochlichnus* at the same scale as the others, except for the burrows of the Chinese mitten crab, *Eriocheir sinensis*. Likewise, all drawings are plan views, except for *Gyrolithes* which is lateral view. *Megagrapton irregulare* after Häntzschel 1975; *Stereobalanus* burrow from Romero-Wetzel 1989; *Ophiomorpha irregulaire* after Bromley and Ekdale 1998; *Eriocheir* burrow from Rudnick et al. 2005; *Gyrolithes marylandicus*, *Thalassinoides suevicus*, *Cosmorhaphe parva*, and *Protopaleodictyon helicoidea* after Seilacher 2007; *Cochlichnus anguineus* from Gibert and Sáez 2009.

The absence of scratches in *S. sinuosus* could be related with taphonomic processes that would prevent its preservation.

Once established the crustacean nature of the Sinusichnus tracemaker, it is worth comparing the architecture of this trace fossil with that of other well-known ichnogenera and ichnospecies. Thus, Thalassinoides suevicus (Rieth, 1932) consists of horizontal burrow systems with common Y-shaped branches as Sinusichnus, but its tunnels are always straight or only gently curved (Ekdale 1992) (Fig. 8). Greater sinuosity is seen in the tunnels of Ophiomorpha irregulaire Frey, Howard, and Pryor, 1978 although they are meandering rather than regularly sinuous as in Sinusichnus (Frey et al. 1978; Bromley and Ekdale 1998) (Fig. 8). Irregular sinuous spreiten burrows characterize Teichichnus flexuosus Schneider, 1962 (Fillion and Pickerill 1990; Gibert and Ekdale 1999), but they show no branching. A geometric regularity comparable to that of Sinusichnus can only be found among crustacean trace fossils in Gyrolithes Saporta, 1884. This vertically helicoidal ichnogenus (Fig. 8) is often connected to complex burrow systems and has a perfect modern analogue in the burrows of the thalassinidean shrimp Axianassa australis (Dworschak and Rodrigues 1997). Although the spiral morphology of Gyrolithes is constructionally very different to the sinusoids of Sinusichnus, it shows the capability of decapods to develop sophisticated behavioral programs resulting in regularly curved architectures.

Regular sinuous morphologies are found in other trace fossils. The best known is probably the ichnogenus Cochlichnus Hitchcock, 1858, which is an unbranched sinusoidal trace (Fig. 8). Such morphology results from the locomotory movement of the tracemaker, probably a nematode worm (Gibert and Sáez 2009). Cochlichnus is not an open burrow but rather a trail, and thus the result of a very different constructional behavior from Sinusichnus. Gibert et al. (1999) compared the sinuosity of both ichnogenera to conclude that they were different as a result of these different behavioral strategies. In the trace fossil record, the geometrical regularity of Sinusichnus can only be compared with that of graphoglyptids (Fig. 8). Graphoglyptids are open burrow networks, interpreted to be produced for farming purposes in deep sea settings (Agrichnia of Ekdale et al. 1984). They bear a variety of regularly patterned architectures (Seilacher 1977, 2007). Some of them consist of regularly sinuous tunnels, including from simple unbranched forms such as Cosmorhaphe Fuchs, 1895 to more complex branched systems such as Belorhaphe Fuchs, 1895, Megagrapton Książkiewicz, 1968, or Protopaleodictyon Książkiewicz, 1970. These burrows, and in particular the last one, exhibit some remarkable resemblances




Fig. 9. Depositional setting of the crustacean burrow *Sinusichnus sinuosus* Gibert, 1996 bearing outcrops in the Vilomara area, Spain. **A**. Stratigraphic log showing the location of *Sinusichnus* (indicated by stars) (vf, very fine-grained sand; vc, very coarse-grained sand). **B**. Correlation panel (from López-Blanco et al. 2000c) showing *Sinusichnus* occurrences in relation to facies belts on the Sant Llorenç del Munt fan-delta complex and within the regressive sequence set of the Vilomara Composite sequence. Location of A is indicated. **C**. Panoramic view of the transition from delta front (sandstone beds on the SE) to prodelta (siltstone and mudstone beds on the NW) including *Sinusichnus* horizons (stars). **D**. Detail of the tabular alternation of sandstones and siltstone beds on the transition from delta front to prodelta that bears *S. sinuosus*.

with *Sinusichnus*, although they are considerably smaller and characteristic of deep sea turbidites. This similarity was already noted by Gibert (1996) and Gibert et al. (1999), who suggested a possible agrichnial function for, at least, the smaller *Sinusichnus* burrows. Although graphoglyptids have been recognized in modern deep sea floor (Ekdale and Berg-

er 1978; Ekdale 1980), the tracemaker remains unknown despite huge efforts to find out its identity (Rona et al. 2009).

Thus, *Sinusichnus* has remarkable affinities with other crustacean burrow networks such as *Thalassinoides* and *Ophiomorpha*, often considered as fodinichnial burrows (Ekdale 1992). On the other hand, the highly regular construc-

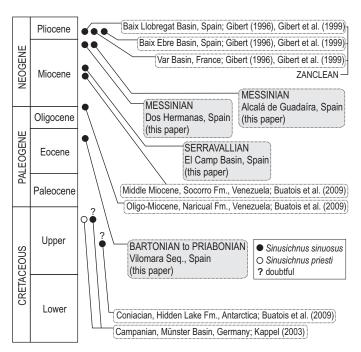


Fig. 10. Stratigraphic distribution of known fossil occurrences of the ichnogenus *Sinusichnus*.

tional pattern of *Sinusichnus* is only comparable to that of graphoglyptids, commonly interpreted as agrichnial burrow systems (Seilacher 1977), which are always much smaller than Sinusichnus and found in very different paleoenvironmental settings. On this basis, discussing about the functionality of Sinusichnus, Gibert et al. (1999) combined the two scenarios: deposit-feeding and farming. Deposit-feeding was also supported by the presence of spreiten. They discussed that in most cases retrusive spreiten were not perfectly vertical but rather oblique and thus pointing to sediment exploitation rather than simple vertical adjustment to sedimentation. In the cases we studied herein, such lateral displacement has not been observed. On the other hand, some material from the Baix Llobregat described by Gibert et al. (1999) lacks spreiten. Thus, the fodinichnial nature of those spreiten is unclear. Although it is likely that the animal processed sediment for feeding purposes when shifting upwards the tunnel, it seems more straightforward that spreiten resulted from reorganization of sediment entering the burrow and adjustment to sedimentation. The slight obliquity of spreiten in some Baix Ebre material must have been an unintentional consequence of the variation in the sinuosity of the tunnel through time. Phycodes-like structures described by Buatois et al. (2009) and observed by the present authors in Vilomara may support deposit-feeding activity of the tracemaker. Modern burrowing thalassinideans exhibit a variety of trophic modes, mainly deposit-feeding, suspension-feeding and farming in chambers, either equally combined or with one dominant over others (e.g., Griffis and Suchanek 1991). Even an agrichnial behavior, similar to those inferred for graphogliptids (i.e., growing of microbes on mucus-lined walls; Seilacher 1977), has been observed in some modern thalassinideans

(e.g., Kinoshita et al. 2008). The farming interpretation of graphoglyptids has not been fully demonstrated yet but it has become the most accepted hypothesis for explaining their complex geometry as an adaptation to environments low in food resources. Although Sinusichnus occurs in shallow marine settings, presumably rich in food, the similarity in the architectural patterns points out to a similar functionality. Gibert et al. (1999) suggested that the agrichnial behavior could have been only effective for the smaller (younger) individuals as food necessities would have increase faster with size than burrow surface. Different feeding behaviors between juveniles and adults of some modern deposit-feeding species have been also described by Jumars et al. (1990). Small networks, of comparable diameter to graphoglyptids, occur associated to large burrows in Vilomara (Eocene) and Baix Ebre (Pliocene), indicating that juveniles did burrow networks with the same architecture as adults.

The agrichnial hypothesis was also supported by Buatois et al. (2009) who established a comparison with the farming interpretation of *Gyrolithes* proposed by Seilacher (2007). Significance of crustacean spiral burrows (mainly *Gyrolithes*) has been widely discussed (e.g., Toots 1963; Linsenmair 1967; Farrow 1971; Beynon and Pemberton 1992; Schober and Christy 1993; Dworschak and Rodrigues 1997; Felder 2001; Clayton 2005; Netto et al. 2007; Gibert et al. 2012). In an attempt to understand the meaning of modern and fossil spiral burrows, different possibilities have been suggested: (i) deterrence and/or protection against predation, (ii) courtship, (iii) adaptation to salinity changes, (iv) facilitation of in-burrow locomotion, (v) microbial farming, (vi) exploitation of food resources, (vii) providing porewater exchange, and (viii) symmetric or asymmetric producers (unequal handedness). This plethora of hypothesis evinces that, as Atkinson and Taylor (1988) pointed out, despite the good knowledge of the architectural diversity of crustacean burrows, at least in intertidal and shallow subtidal settings, much further information about their physiological ecology is needed.

The fact that Gyrolithes and Sinusichnus are both geometrically regular, curved crustacean burrows does not necessarily imply that they must share a similar functionality but rather may be a consequence of the anatomical and navigational capabilities of decapods to develop such sophisticated constructional behaviors. Thus, helicoidal burrows generally constitute only a part of a more complex burrow system and they may represent a strategy to exploit a localized resource and thus, a facultative behavior. On the contrary, the sinuous regularity of Sinusichnus constitutes the obligatory architectural behavior of the tracemaker. So, according to this difference between facultative or obligatory behaviors, among the hypotheses mentioned above to explain the functionality of Gyrolithes, only two seem to be adequate for Sinusichnus: microbial farming and predator deterrence. The first has been discussed above. The second option is linked with the "housekey" analogy proposed by Seilacher (2007; see also Rona et al. 2009), who suggested that the different geometric complexity of graphoglyptids could perhaps have evolved

as a mechanism to allow access into the burrow only to the tracemakers of each particular architecture, and to dissuade, mislead or warn possible intruders.

Paleoenvironmental significance.—The four new occurrences of Sinusichnus sinuosus described herein come from strata deposited in shallow marine settings. Among them, the Eocene locality at Vilomara has the best sedimentological and stratigraphic control thanks to previous detail study of extensive outcrops of the Sant Llorenç de Munt fan delta complex along the Santa Creu valley and neighboring areas (López-Blanco 1993, 1996; López-Blanco et al. 2000a-c; Cabello et al. 2010, 2011). Sinusichnus is particularly abundant in several outcrops in the upper regressive sequence set of the Vilomara composite sequence (Fig. 9A, B). These outcrops correspond to thin (centimetric) alternation of siltstone and fine-grained sandstone (Fig. 9C, D) deposited below mean fair-weather wave base, at the transition between distal sandy delta front and offshore-prodelta mudstone beds. S. sinuosus traces are preserved in the interface between sand and silt. The well-exposed outcrops allows estimating a horizontal distance of less than 1 km from the paleocoastline and a paleodepth not deeper than few tens of meters (Fig. 9B) indicating the delta front to prodelta (nearshore to offshore) transition habitat preference of the tracemakers. Occurrences in deeper prodelta muddy facies associated to sandy turbidites are much less common. In this more distal setting, Sinusichnus is a secondary constituent of an Asterosoma-dominated ichnofabric.

The locality of Dos Hermanas constitutes an isolated Messinian outcrop, which has not been yet studied in detail. The succession is constituted by interbedded silty clay and silty sandstone. S. sinuosus is abundant all along the section. Macrofauna and microfauna are indicative of shallow-marine nearshore conditions, which is consistent with the ichnological assemblage accompanying S. sinuosus (Thalassinoides, Teichichnus, cf. Bichordites). The nearly 20-m thick section does not show any particular organization of sedimentary facies, what together with the absence of a more detailed knowledge of other neighboring localities, only allow to interpret the depositional setting as a coastal terrigenous system. In contrast, S. sinuosus from the other Messinian locality in the Guadalquivir Basin at Alcalá de Guadaíra occurs in bioclastic calcarenites (Guadaira Formation). These facies, which contain pectinid, oysters, cirripeds, and echinoids, were studied by Clauss (1991) who concluded that they were deposited in a mixed siliciclastic-carbonate platform, under shallow, open marine conditions. Bajo et al. (2008) suggested a shallow marine infralittoral depositional environment characterized by coarse detritic bottoms with variable hydrodynamic energy. S. sinuosus is abundant in relation to thin muddy horizons in the lowermost part of the calcarenitic unit. Finally, S. sinuosus from the Serravalian of Tarragona also occurs in units interpreted as deposited in a mixed silicilastic-carbonate platform (Cabrera et al. 1991). Nevertheless, although they are found on top of a quartzitic biocalcarenite, the traces are genetically related to the overlaying unit of grey marls, as its infill is predominantly marly. Thus, in this locality *S. sinuosus* is linked to a surface indicative of a major depositional change due to the entry of terrigenous sediment during a regressive pulse. The poor outcropping conditions of the terrigenous unit prevent any further interpretation.

These new occurrences confirm the predominantly shallow-marine character of S. sinuosus already indicated by most previous findings. Thus, Buatois et al. (2009) interpreted the strata containing S. sinuosus in the Upper Cretaceous of Antarctica and the Oligo-Miocene of Venezuela as deposited in fan delta or delta settings. On the other hand, Lower Pliocene occurrences described by Gibert (1996; Gibert et al. 1999) come from marginal marine embayments or "rias" produced as a result of flooding of Messinian canyons in the NW Mediterranean. In two of them, the Baix Ebre and Baix Llobregat Basins (NE Spain), deposition took place in shallow marine coastal systems with occasional salinity stressed conditions (Gibert and Martinell 1993, 1996). In contrast, Sinusichnus from the Var Basin (SE France) was related to distal facies of a deep Gilbert-type-like delta at depths estimated between 100 and 200 m (Gibert and Martinell 1998). Gibert et al. (1999) tried to explain this unusual occurrence by speculating that the producing organisms may have been displaced alive by turbiditic flows from their original shallow habitats to deeper environments, a scenario previously proposed as "doomed pioneering" by Grimm and Föllmi (1994) for deep-sea occurrences of *Thalassinoides* and *Gyrolithes* in the Oligo-Miocene of Mexico. Occurrence of Sinusichnus in Campanian deep sea deposits from the Münster Basin could also be explained by a similar mechanism (Kappel 2003).

**Temporal distribution**.—Gibert (1996) considered to be feasible that Sinusichnus sinuosus was the trace fossil of a single decapod taxon inhabiting the western Mediterranean during the Pliocene after taking into consideration its limited geographic and temporal distribution. Later publications have greatly expanded both (Fig. 10). The presence of the ichnospecies in the Neogene is well established with undisputable occurrences in the Upper Oligocene-Lower Miocene of Venezuela (Buatois et al. 2009), Middle Miocene of Venezuela (Buatois et al. 2009) and Spain, and Upper Miocene of Spain. The new occurrence described herein from Vilomara (Ebro Basin) clearly extends the range of Sinusichnus to the Eocene. Older records of the ichnogenus are not so clear. Kappel (2003) recorded Sinusichnus sinuosus and a second ichnospecies, S. priesti, in the Upper Cretaceous (Campanian) of Germany. Although the specimen figured as S. sinuosus (Kappel 2003: fig. 11.5.4) is much less regular than typical for the ichnospecies and lacks any branching, pictures of S. priesti provided by the author (Kappel 2003: fig. 11.5.5, table II: fig. 2, table III: fig. 1) display very similar architectural features (branching, regular sinuosity, spreiten) to those of S. sinuosus. The only difference between both ichnospecies is the presence of bioglyphs in S. priesti. Another Upper Cretaceous occurrence was reported by Buatois et al. (2009) from

the Coniacian of Antarctica. The specimen of *S. sinuosus* figured by these authors (Buatois et al. 2009: fig. 2A) displays some branches but renders some doubts because of its irregular sinuosidal pattern and low amplitude/wavelength ratio compared to other occurrences. Only one older possible occurrence is known to the present authors. Gibert and Ekdale (1999) described one single burrow network bearing sinuous tunnels from the Middle Jurassic of Utah, which showed some similarities with *Sinusichnus*. Nevertheless, without access to further material the authors preferred to describe it as *Thalassinoides*? isp., an option that is followed herein.

Being the Jurassic record doubtful and clearly insufficient, we can avow that the ichnogenus Sinusichnus has a known stratigraphic record extending from the Upper Cretaceous to the Pliocene. The new occurrences demonstrate that this trace fossil is not so uncommon as previously thought (cf. Gibert 1996) and hopefully its adequate recognition should expand even more this database in the future. Nevertheless, the suggestion of Gibert (1996) that the ichnogenus could be produced by a single decapod taxon or, to put in different words, that it is a "monophyletic" ichnogenus, may still hold. Gibert (2003) addressed the problem of monophyly and polyphyly in trace fossils, and based on previous work done by modern ethologists proposed a series of criteria to recognize behavioral homology and homoplasy in the ichnological record. While the more or less continuous stratigraphic record supports monophyly ("stratigraphic criterion"), the consistent, complex, and highly patterned architecture of Sinusichnus complies with the "ichnocomplexity criterion", which may be stated as "the more complex is a behavior recorded by one or several ichnotaxa, the more likely the behavior is homologous". Thus, the constructional and functional behavior recorded by Sinusichnus very likely records the work of a particular decapod taxon, which may still exist today and have yet to be recorded in modern settings. The evolution of this sophisticated behavior took place in the Upper Cretaceous, if not earlier, in the framework of the Mesozoic diversification of decapods, which was particularly important during the Cretaceous (Carmona et al. 2004). This diversification led to the increasing abundance and diversity of crustacean trace fossils as part of the evolution of new life strategies in the context of the Mesozoic Marine Revolution (Carmona et al. 2004; Buatois et al. 2009).

### Conclusions

- The new occurrences of the ichnogenus Sinusichnus described herein demonstrate that this trace fossil is not so uncommon as previously thought and complete its known record from the Upper Cretaceous until the Lower Pliocene.
- The sinusoidal regularity of Sinusichnus evidences a sophisticated behavior whose functional significance is not clear. In addition to the previous hypothesis proposed for this trace fossil, according to which Sinusichnus is the result of a combination of fodinichnial and agrich-

- nial behavior, this complex geometry may have been also evolved as a defensive mechanism to deter the entrance of intruders into the burrow.
- Sinusichnus is most characteristic of shallow marine, offshore to nearshore transition environments, particularly deltaic settings. Nevertheless, it may occur in deeper water settings.
- Sinusichnus records the work of an unknown group of decapod crustaceans, which developed complex burrow architecture as a result of a successful highly-sophisticated behavioral program. The evolution of such behavior has to be framed within the Cretaceous diversification experimented by decapods.

### Acknowledgements

During the revision of this article, there was the sudden and untimely death of one of the authors, Jordi Maria de Gibert. The remaining authors would like to highlight the indispensable role of Jordi Maria during the elaboration of this paper. Since in 1996, Jordi Maria was himself, who erected the trace fossil Sinusichnus sinuosus, he was especially excited with this manuscript. This article is dedicated to Jordi Maria's memory as a mentor and friend. The authors acknowledge the comments provided by reviewers Luis A. Buatois (University of Saskatchewan, Canada) and Masakazu Nara (Kochi University, Kochi, Japan). We also appreciate the help provided in the field of Carlos Cónsole (National University of Tucuman, Argentina), Manuel Vicente Maestre, and Joaquin Cárdenas (both from Palaeontological section of the Museum of Alcalá de Guadaíra, Spain), and the technical assistance of Alejandro Gallardo (University of Barcelona, Spain) in the preparation of some specimens. Diego García Ramos and Hugo Corbí (both from University of Alicante, Spain) assisted in the dating of outcrops in the Guadalquivir Basin. This study is part of the activities of the research projects CGL 2010-15047 and MODELGEO (CGL2010-15294) of the Spanish Science and Innovation Ministry. ZB is supported by a F.P.I. doctoral fellowship of the same ministry.

#### References

Atkinson, R.J.H. and Taylor, A.C. 1988. Physiological ecology of burrowing decapods. *Symposia of the Zoological Society of London* 59: 201–226.

Bajo, I., Rico-García, A., Cárdenas-Carretero, J., Maestre, V., and Borghi, E. 2008. Asociación de equinoideos en las calcarenitas messinienses de Alcalá de Guadaíra (Sevilla, SO España). Geogaceta 45: 55–58.

Belaústegui, Z. and Gibert, J.M. de 2009. Icnofábrica de *Cylindrichnus* en el Mioceno de la costa de Tarragona (Cataluña, España). *Paleolusitana* 1: 97–104

Belaústegui, Z. and Gibert, J.M. de 2011. Middle Miocene temperate carbonates from NE Spain: an ichnological and taphonomic approach to depositional interpretation. *In*: B. Bádenas, M. Aurell, and A.M. Alonso-Zarza (eds.), 28th IAS Meeting of Sedimentology 2011, Zaragoza, Spain, Abstracts, 371 pp. IAS – International Association of Sedimentologists, Zaragoza.

Belaústegui, Z., Gibert, J.M. de, Domènech, R., Muñiz, F., and Martinell, J. 2011. Tafonomía y contexto paleoambiental de los restos de un cetáceo del Mioceno medio de Tarragona (NE España). Geobios 44: 19–31.

Belaústegui, Z., Gibert, J.M. de, Domènech, R., Muñiz, F., and Martinell, J. 2012. Clavate borings in a Miocene cetacean skeleton from Tarragona (NE Spain) and the fossil record of marine bone bioerosion. *Palaeogeography*, *Palaeoclimatology*, *Palaeoecology* 323–325: 68–74.

- Belaústegui, Z., Muñiz, F., and Gibert, J.M. de 2010. Madrigueras de *Uca tangeri* (Decapoda: Brachyura: Ocypodidae), ensayos de moldeo con resinas en el Estuario del río Piedras (Lepe, Huelva, SO España). *Cidaris* 30: 73–76.
- Beynon, B.M. and Pemberton, S.G. 1992. Icnological signature of a brackish water deposit: an example from the Lower Cretaceous Grand Rapids Formation, Cold Lake Oil Sands area, Alberta. *In*: S.G. Pemberton (ed.), Applications of Ichnology to Petroleum Exploration: A Core Worshop. *Society of Economic Paleontologists and Mineralogists, Core Workshop* 17: 191–221.
- Braga, J.C., Martín, J.M., and Aguirre, J. 2002. Southern Spain. *In*: W. Gibbons and T. Moreno (eds.), *The Geology of Spain*, 320–327. Geological Society, London.
- Bromley, R.G. 1996. *Trace Fossils. Biology, Taphonomy and Applications*. 361 pp. Chapman and Hall, London.
- Bromley, R.G. and Ekdale, A.A. 1998. *Ophiomorpha irregulare* (trace fossil): Redescription of the ichnospecies from the Cretaceous of the Book Cliffs and Wasatch Plateau, Utah. *Journal of Paleontology* 72: 773–778.
- Bromley, R.G. and Frey, R.W. 1974. Redescription of the trace fossil *Gyrolithes* and taxonomic evaluation of *Thalassinoides*, *Ophiomorpha* and *Spongeliomorpha*. *Bulletin of the Geological Society of Denmark* 23: 311–335.
- Buatois, L.A., Macsotay, O., and Quiroz, L.I. 2009. *Sinusichnus*, a trace fossil from Antartica and Venezuela: expanding the datasets of crustaceans burrows. *Lethaia* 42: 511–518.
- Cabello, P., Falivene, O., López-Blanco, M., Howell, J., Arbués, P., and Ramos, E. 2010. Modelling facies belt distribution in fan deltas coupling sequence stratigraphy and geostatistics: The Eocene Sant Llorenç del Munt example (Ebro foreland basin, NE Spain). Marine and Petroleum Geology 27: 254–272.
- Cabello, P., Falivene, O., López-Blanco, M., Howell, J., Arbués, P., and Ramos, E. 2011. An outcrop-based comparison of facies modelling strategies in fan-delta reservoir analogues from the Eocene Sant Llorenç del Munt fan-delta (NE Spain). Petroleum Geoscience 17: 65–90.
- Cabrera, L., Calvet, F., Guimerà, J., and Permanyer, A. 1991. El registro sedimentario miocénico en los semigrabens del Vallès-Penedès y de El Camp: organización secuencial y relaciones tectónica-sedimentación. *Libro-Guía Excursión 4, I Congreso del grupo español del Terciario*. 132 pp. University of Barcelona, Barcelona.
- Cabrera, L., Roca, E., Garcés, M., and de Porta, J. 2004. Estratigrafia y evolución tectonosedimentaria oligocena superior-neógena del sector central del margen catalán (Cadena Costero-Catalana). *In*: J.A. Vera (ed.), *Geología de España*, 569–572. SGE-IGME, Madrid.
- Carmona, N.B., Buatois, L.A., and Mángano, M.G. 2004, The trace fossil record of burrowing decapod crustaceans: Evaluating evolutionary radiations and behavioural convergence. *In*: B.D. Webby, M.G. Mángano, and L.A. Buatois, (eds.), Trace Fossils in Evolutionary Palaeoecology. *Fossils and Strata* 51: 143–153.
- Cavagnetto, C. and Anadón, P. 1996. Preliminary palynological data on floristic and climatic changes during the Middle Eocene–Early Oligocene of the eastern Ebro Basin, northeast Spain. Review of Palaeobotany and Palynology 92: 281–305.
- Clauss, F.L. 1991. Las microfacies carbonatadas neógenas en un sector occidental de la Depresión del Bajo Guadalquivir. Estudios geológicos 47: 183–192
- Clayton, D. 2005. Substrate (acoustic/vibrational) communication and ecology of the ghost crab *Ocypode jousseaumei* (Brachyura: Ocypodidae). *Marine and Freshwater Behaviour and Physiology* 38: 53–70.
- Droser, M.L. and Bottjer, D.J. 1986. A semiquantitative field classification of ichnofabrics. *Journal of Sedimentary Research* 56: 558–559.
- Dworschak, P.C. and Rodrigues, S. de A. 1997. A modern analogue for the trace fossil *Gyrolithes*: burrows of the thalassinidean shrimp *Axianassa australis*. *Lethaia* 30: 41–52.
- Ekdale, A.A. 1980. Graphoglyptid burrows in modern deep-sea sediments. *Science* 207: 304–306.
- Ekdale, A.A. 1992. Muckraking and Mudslinging: the joys of deposits-feeding. In: C.G. Maples and R.W. West (eds.), Trace Fossils, Short Courses in Paleontology, 5, 145–171. Paleontological Society, Knoxville.

- Ekdale, A.A. and Berger, W.H. 1978. Deep-sea ichnofacies: modern organism traces on and in pelagic carbonates of the western equatorial pacific. *Palaeogeography, Palaeoclimatology, Palaeoecology* 23: 263–278.
- Ekdale, A.A. and Gibert, J.M. de 2010. Paleoethologic significance of bioglyphs: fingerprints of the subterraneans. *Palaios* 25: 540–545.
- Ekdale, A.A., Bromley, R.G., and Pemberton, S.G. 1984. Ichnology, the use of trace fossils in sedimentology and stratigraphy. Society of Economic Paleontologists and Mineralogists Short Course 15: 317 p.
- Farrow, G.E. 1971. Back-reef and lagoonal environments of Aldabra Atoll distinguished by their crustacean burrows. Zoological Society of London, Symposium 28: 455–500.
- Felder, D.L. 2001. Diversity and ecological significance of deep-burrowing macrocrustaceans in coastal tropical waters of the Americas (Decapoda: Thalassinidea). *Interciencia* 26: 440–449.
- Fillion, D. and Pickerill, R.K. 1990. Ichnology of the Upper Cambrian? to Lower Ordovician Bell Island and Watana groups of eastern Newfoundland, Canada. *Palaeontographica Canadiana* 7: 1–119.
- Frey, R.W., Howard, J.D., and Pryor, W.A. 1978. *Ophiomorpha*: its morphologic, taxonomic, and environmental significance. *Palaeogeography, Palaeoclimatology, Palaeoecology* 23: 199–229.
- Fontboté, J.M., Guimerà, J., Roca, E., Sàbat, F., Santanach, P., and Fernández-Ortigosa, F. 1990. The Cenozoic geodynamic evolution of the Valencia Trough (Western Mediterranean). Revista de la Sociedad Geológica España 3: 249–259.
- Fuchs, T. 1895. Studien über Fucoiden and Hieroglyphen. Akademie der Wissenschaften zu Wien, mathematisch-naturwissenschaftliche Klasse, Denkschriften 62: 369–448.
- Gibert, J.M. de 1996. A new decapod burrow system from the NW Mediterranean Pliocene. Revista Española de Paleontología 11: 251–254.
- Gibert, J.M. de 2003. Criterios icnológicos para reconocer comportamientos homólogos y homoplásicos en el registro fósil. Asociación Paleontológica Argentina. Publicación Especial 9: 9–15.
- Gibert, J.M. de and Ekdale, A.A. 1999. Trace fossil assemblages reflecting stressed environments in the Middle Jurassic Carmel Seaway of central Utah. *Journal of Paleontology* 73: 711–720.
- Gibert, J.M. de and Ekdale, A.A. 2010. Paleobiology of the crustacean trace fossil *Spongeliomorpha iberica* in the Miocene of southeastern Spain. *Acta Palaeontologica Polonica* 55: 733–740.
- Gibert, J.M. de and Martinell, J. 1993. Controles paleoambientales sobre la distribución de las paleoicnocenosis en el estuario plioceno del Baix Llobregat (Barcelona, Catalunya). Revista Española de Paleontología 8: 140–146.
- Gibert, J.M. de and Martinell, J. 1996. Trace fossil assemblages and their palaeoenvironmental significance in the Pliocene marginal marine deposits of the Baix Ebre (Catalonia, NE Spain). *Géologie Méditerranéenne* 23: 211–225.
- Gibert, J.M. de and Martinell, J. 1998. Ichnofabric analysis of the Pliocene marine sediments of the Var Basin (Nice, NE France). *Geobios* 31: 271–281.
- Gibert, J.M. de and Sáez, A. 2009. Paleohydrological significance of trace fossil distribution in Oligocene fluvial-fan-to-lacustrine systems of the Ebro Basin, Spain. *Palaeogeography, Palaeoclimatology, Palaeoecol*ogy 272: 162–175.
- Gibert, J.M. de, Jeong, K., and Martinell, J. 1999. Ethologic and ontogenic significance of the Pliocene trace fossil *Sinusichnus sinuosus* from the northwestern Mediterranean. *Lethaia* 32: 31–40.
- Gibert, J.M. de, Mas, G., and Ekdale, A.A. 2012. Architectural complexity of marine crustacean burrows: unusual helical trace fossils from the Miocene of Mallorca, Spain. *Lethaia* 45: 574–585.
- Gómez-Paccard, M., López-Blanco, M., Costa, E., Garcés, M., Beamud, E., and Larrasoaña, J.C. 2012. Tectonic and climatic controls on the sequential arrangement of an alluvial fan/fan-delta complex (Montserrat, Eocene, Ebro Basin, NE Spain). *Basin Research* 24: 437–455.
- González Delgado, J.A. (coord.), Civis, J., Dabrio, C.J., Goy, J.L., Ledesma, S., Pais, J., Sierro, F.J., and Zazo, C. 2004. Cuenca del Guadalquivir. In: J.A. Vera (ed.), Geología de España, 543–550. SGE-IGME, Madrid. Griffis, R.B. and Suchanek, T.K. 1991. A model of burrow architecture and

- trophic modes in thalassinidean shrimps (Decapoda: Thalassinidea). *Marine Ecology Progress Series* 79: 171–183.
- Grimm, K.A. and Föllmi, K.B. 1994. Doomed pioneers; allochtonous crustacean tracemakers in anaerobic basinal strata, Oligo-Miocene San Gregorio Formation, Baja California Sur, Mexico. *Palaios* 9: 313–334.
- Häntzschel, W. 1975. Trace Fossils and Problematica. In: C. Teichert (ed.), Treatise on Invertebrate Paleontology, Part W, Miscellanea, Supplement I, W1–W269. The Geological Society of America and the University of Kansas, Lawrence.
- Hertweck, G. 1986: Burrows of the polychaete *Nereis virens SARS*. *Senckenbergiana Maritima* 17: 319–331.
- Hitchcock, E. 1858. *Ichnology of New England. A Report on the Sand*stone of the Connecticut Valley, Especially Its Fossil Footmarks. 220 pp. W. White, Boston.
- Jumars, P.A., Mayer, L.M., Deming, J.W., Baross, J.A., and Wheatcroft, R.A. 1990. Deep-sea deposit-feeding strategies suggested by environmental and feeding constraints. *Philosophical Transactions of the Roy*al Society, London A 331: 85–101.
- Kappel, O. 2003. Ichnofossilien im Campanium des SE-Münsterlanders. Münstersche Forschungen zur Geologie und Paläontologie 96: 1–195.
- Kinoshita, K., Wada, M., Kogure, K., and Furota, T. 2008. Microbial activity and accumulation of organic matter in the burrow of the mud shrimp, *Upogebia major* (Crustacea: Thalassinidea). *Marine Biology* 153: 277–283.
- Książkiewicz, M. 1968. O niektórych problematykach z fliszu Karpat Polskich (Część III). Rocznik Polskiego Towarzystwa Geologicznego 38: 3–17.
- Książkiewicz, M. 1970. Observations on the ichnofauna of the Polish Carpathians. In: T.P. Crimes and J.C. Harper (eds), Trace Fossils. Geological Journal, Special Issue 3: 283–322.
- Linsenmair, K.E. 1967. Konstruktion und Signalfunktion der Sandpyramide der Reiterkrabbe *Ocypode saratan* Forsk. (Decapoda Brachyura Ocypodidae). *Zeitschrift für Tierpsychologie* 24: 403–456.
- López-Blanco, M. 1993. Stratigraphy and sedimentary development of the Sant Llorenç del Munt fan-delta complex (Eocene, southern Pyrenean foreland basin, northeast Spain). *In:* L.E. Frostick and R. Steel (eds.), Tectonic Controls and Signatures in Sedimentary Successions. *International Association of Sedimentologists, Special Publication* 20: 67–88.
- López-Blanco, M. 1996. Estratigrafia Secuencial de Sistemas Deltaicos de Cuencas de Antepaís: Ejemplos de Sant Llorenç del Munt, Montserrat y Roda (Paleógeno, Cuenca de antepaís surpirenaica). 238 pp. Unpublished Ph.D. thesis, University of Barcelona, Bracelona.
- López-Blanco, M., Marzo, M., Burbank, D., Vergés, J., Roca, E., Anadón, P., and Piña, J. 2000a. Tectonic and climatic controls on the development of foreland fan deltas: Montserrat and Sant Llorenç del Munt systems (Middle Eocene, Ebro basin, NE Spain). Sedimentary Geology 138: 17–39.
- López-Blanco, M., Piña, J., and Marzo, M. 2000b. Anatomy of regressive tracts in a regressive sequence set: Vilomara unit, Sant Llorenç del Munt, Ebro Basin, NE Spain. *Sedimentary Geology* 138: 143–159.
- López-Blanco, M., Piña, J., and Marzo, M. 2000c. Transgressive-regressive sequence hierarchy of foreland, fan delta clastic wedges (Montserrat and Sant Llorenç del Munt, Middle Eocene, Ebro basin, Spain). Sedimentary Geology 138: 41–69.
- Netto, R.G., Buatois, L.A., Mángano, M.G., and Balistieri, P. 2007. *Gyrolithes* as a multipurpose burrow: An ethologic approach. *Revista Brasileira de Paleontologia* 10: 157–168.
- Pemberton, G.S., Risk, M.J., and Buckley, D.E. 1976. Supershrimp: Deep Bioturbation in the Strait of Canso, Nova Scotia. *Science* 192: 790–791.
- Perconig, E. 1966. Sobre la proposición del nuevo término estratigráfico "Andaluciense" para indicar la fase terminal del Mioceno de facies marina. *Notas y Comunicaciones del Instituto Geológico y Minero de España* 91: 13–40.
- Pervesler, P. and Dworschak, P.C. 1985. Burrows of *Jaxea nocturna* Nardo in the Gulf of Trieste. *Senckenbergiana maritima* 17: 33–53.
- Riaza, C. and Martínez del Olmo, W. 1996. Depositional model of the Guadalquivir Gulf of Cadiz Tertiary basin. *In*: P.F. Friend and C.J. Dabrio

- (eds.), Tertiary Bbasins of Spain: The Stratigraphic Record of Crustal Kinematics, 330–338. Cambridge University Press, Cambridge.
- Rico-García, A., Cárdenas, J., Bajo, I., Maestre, V., and Civis, J. 2008. La sección "Hacienda Clarevot" (Sevilla, SO España) y su registro paleontológico (Neógeno superior, Cuenca del Guadalquivir). In: J.A. González-Delgado and J. Civis (eds.), The Atlantic Neogene in the International Year of the Earth Planet, Abstract book, Fourth Congress Buenos Aires (Argentina), 37. University of Salamanca, Salamanca.
- Rieth, A. 1932. Neue Funde spongeliomorpher Fucoiden aus dem Jura Schwabens. Geologische und palaeontologishe Abhandlungen, new ser. 19: 257–294.
- Roca, E., Sans, M., Cabrera, L., and Marzo, M. 1999. Oligocene to Middle Miocene evolution of the central Catalan margin (northwestern Mediterranean). *Tectonophysics* 315: 209–229.
- Romero-Wetzel, M.B. 1989. Branched burrow-systems of the enteropneust stereobalanus canadensis (spengel) in deep-sea sediments of the Vöring-plateau, Norwegian sea. *Sarsia* 74: 85–89.
- Rona, P., Seilacher, A., de Vargas, C., Gooday, A.J., Bernhard, J.M., Bowser, S., Vetriani, C., Wirsen, C.O., Mullineaux, L., Sherrell, R., Grassle, J.F., Low, S., and Lutz, R.A. 2009. *Paleodictyon nodosum*: A living fossil on the deep-sea floor. *Deep-Sea Research II* 56: 1700–1712.
- Rudnick, D.A., Chan, V., and Resh, V.H. 2005. Morphology and impacts of the burrows of the Chinese mitten crab, *Eriocheir sinensis* H. Milne Edwards (Decapoda, Grapsoidea), in South San Francisco Bay, California, U.S.A. *Crustaceana* 78: 787–807.
- Sanz de Galdeano, C. and Vera, J.A. 1992. Stratigraphic record and palaeogeographical context of the Neogene basins in the Betic Cordillera, Spain. *Basin Research* 4: 21–36.
- Saporta, G. de. 1884. *Les organismes problématiques des anciennes mers*. 102 pp. Paris, Masson.
- Schneider, W. 1962. Lebensspuren aus der Grafenthaler Sene (Ordovizium) am Schwarzburger Sattel. Geologie 11: 954–960.
- Schober, U.M. and Christy, J.H. 1993. Sand disposal of the painted ghost crab *Ocypode gaudichaudii* (Decapoda: Ocypodidae): A possible role in courtship. *Marine Biology* 116: 53–60.
- Seike, K., Jenkins, R.G., Watanabe, H., Nomaki, H., and Sato, K. 2012. Novel use of burrow casting as a research tool in deep-sea ecology. *Biology Letters* 8: 648–651.
- Seilacher, A. 1977. Pattern analysis of *Paleodictyon* and related trace fossils. *In*: T.P. Crimes and J.C. Harper (eds.), Trace Fossils 2. *Geological Journal, Special Issue* 9: 289–334.
- Seilacher, A. 2007. Trace Fossil Analysis. 226 pp. Springer-Verlag, Berlin. Sierro, F.J., González Delgado, J.A., Dabrio, C.J., Flores, J.A., and Civis, J. 1990. The Neogene of the Guadalquivir Basin (SW Spain). Paleontología i evolució, Memoria especial 2: 210–250.
- Sierro, F.J., Gónzalez-Delgado, J.A., Dabrio, C.J., Flores, J.A., and Civis, J. 1996. Late Neogene depositional sequences in the foreland basin of Guadalquivir (SW Spain). *In: P.F. Friend and C.J. Dabrio (eds.)*, *Tertiary Basins of Spain: The Stratigraphic Record of Crustal Kinematics*, 339–345. Cambridge University Press, Cambridge.
- Toots, H. 1963. Helical burrows as fossil movement patterns. Contributions to Geology 2: 129–134.
- Torres, T. de, Fernández, M.C., Leyva, F., Granados, L.F., Martínez, F., Borragán, J., and Antón, S. 1977. *Mapa Geológico de España escala 1:50.000 (MAGNA). Hoja de Dos Hermanas (1002)*. Instituto Geológico y Minero de España, Madrid.
- Vera, J.A. 2000. El Terciario de la Cordillera Bética: estado actual de conocimientos. Revista de la Sociedad Geológica de España 2: 345–373.
- Verdenius, J.G. 1970. Neogene stratigraphy of the western Guadalquivir Basin (southern Spain). Utrecht Micropaleontological Bulletins 3: 7–109.
- Vergés, J., Fernández, M., and Martínez, A. 2002. The Pyrenean orogen: pre-, syn-, and post- collisional evolution. *In*: G. Rousebaum and L.G. Lister (eds.), Reconstruction of the Evolution of the Alpine-Himalayan Orogen. *Journal of the Virtual Explorer* 8: 55–74.
- Zoetemeijer, R., Desegaulx, P., Cloething, S., Roure, F., and Moretti, I. 1990. Lithospheric dynamics and tectonic-stratigraphic evolution of the Ebro basin. *Journal of Geophysical Research* 95: 2701–2711.